GSA

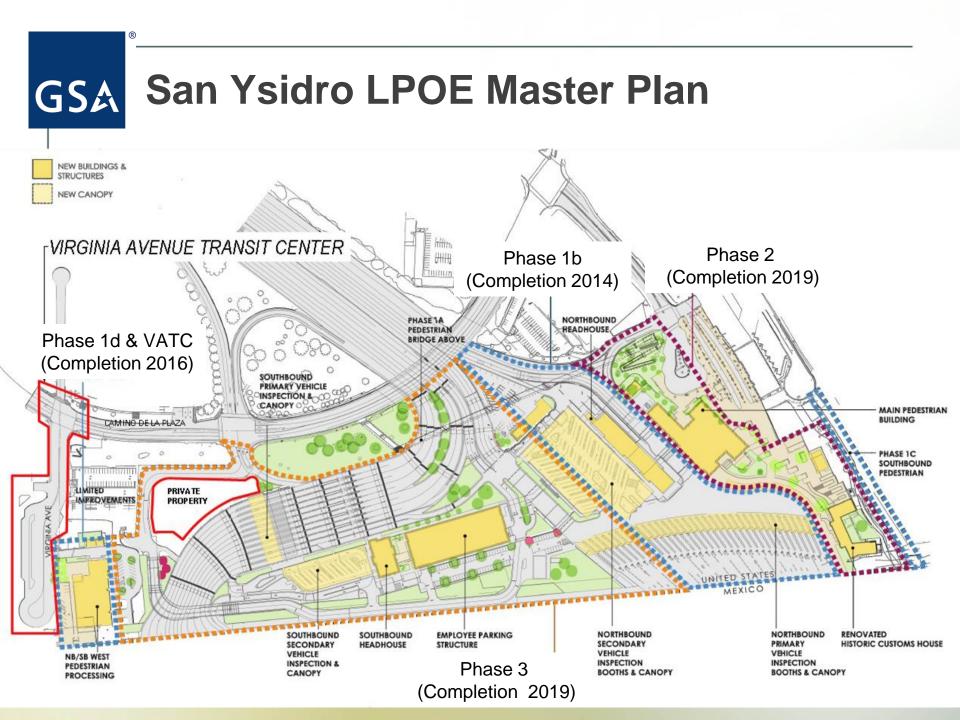
California-Baja California Land Port of Entry Update

U.S. General Services Administration

July 19, 2018 Tijuana, Mexico

GSA San Ysidro LPOE Master Plan





GSA San Ysidro Phase 2 Project Scope

- New Northbound Pedestrian Building
 - •22 Northbound Pedestrian Processing Lanes
- Historic Customs House Renovation & Southbound Addition
 4 Southbound Pedestrian Processing Lanes
- Pedestrian Plazas and New Southbound Route
- 1 Dedicated Northbound Bus Lane

GSA San Ysidro Phase 2 Project Schedule

- Design Start	October	2015
- Construction Start	August	2016
- Design Completion	May	2017
- Construction Completion	Summer	2019

GSA Main Pedestrian Building North Elevation



GSA Construction Progress Main Pedestrian Building North Elevation



GSA Design Northbound Pedestrian Processing




GSA Construction Progress Northbound Pedestrian Processing




GSA Design Southbound Pedestrian Processing



GSA Construction Progress Southbound Pedestrian Processing



GSA Construction Progress Looking South




GSA San Ysidro Phase 2 Project Summary

Summer 2018 Completion

- New Northbound Pedestrian Building Opening
 •22 Northbound Pedestrian Processing Lanes
- 1 Dedicated Northbound Bus Lane

Spring 2019 Completion

- Historic Customs House Renovation & Southbound Addition
 - 4 Southbound Pedestrian Processing Lanes
- Pedestrian Plazas and New Southbound Route



GSA San Ysidro Phase 3 Project Scope

- Adds 10 Southbound (SB) lanes of vehicular throughput; and 8 Northbound (NB) lanes of vehicular throughput with 15 NB Primary Canopy vehicular inspection booths
- SB Primary, SB Secondary Canopy and SB Headhouse
- Employee parking structure
- Expansion of NB Primary & Secondary Canopies, NB
 Support Building & Employee Access
- Geo-Exchange system and photovoltaics


GSA San Ysidro Phase 3 Project Schedule

- Design Start	March	2014
- Design Completion	July	2015
 Construction Start 	August	2016
- Construction Completion	Q4	2019

GSA Phase 3 Proposed Southbound Lanes

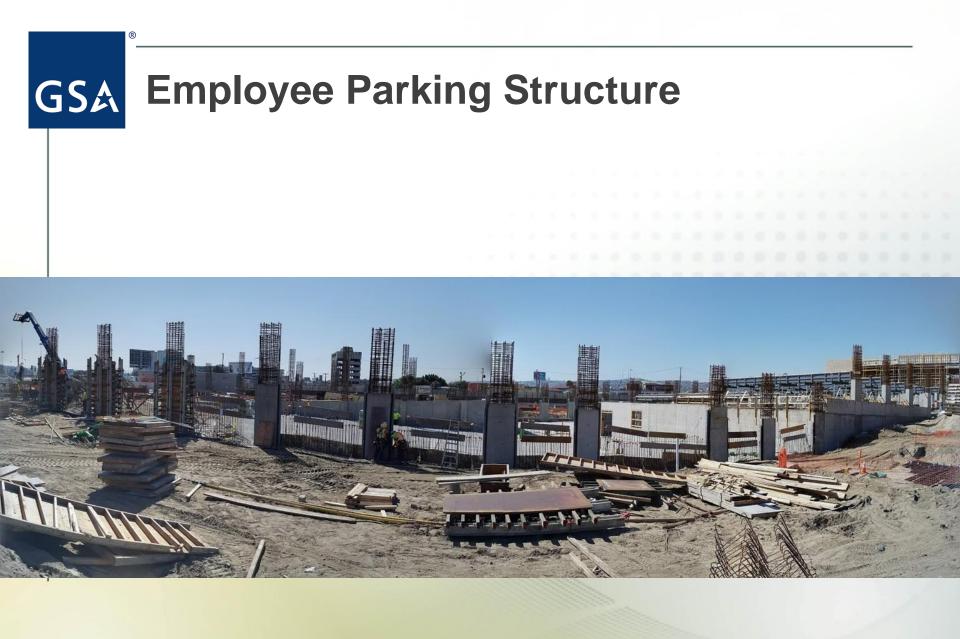






GSA San Ysidro Phase 3 Progress Photos





GSA Southbound Primary Canopy Lift




GSA Parking Structure & Southbound Headhouse



GSA Southbound Headhouse





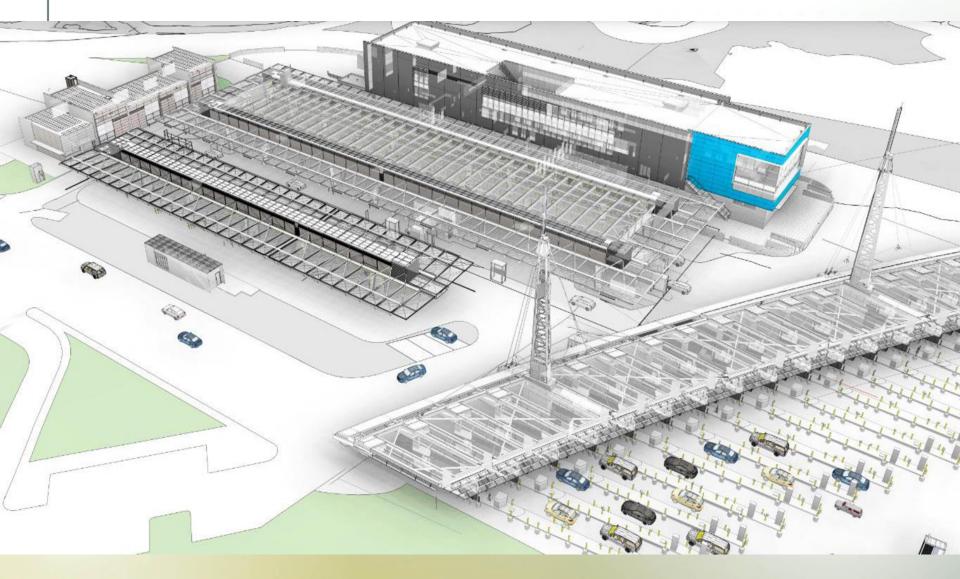




GSA Phase 3 Northbound POV Realignment




GSA Phase 3 Extension of Northbound Primary POV & Secondary Inspection



GSA Phase 3 Schedule Summary

Open Temp SB I-5 Reroute	Q3	2017
SB I-5 Realignment Start	Q3	2017
SB I-5 Realignment Finish	Q1	2019
Now NR Lanca Start	02	2010
New NB Lanes Start	Q2	2019
New NB Lanes Finish	Q4	2019
Construction Completion	Q4	2019





GSA

R

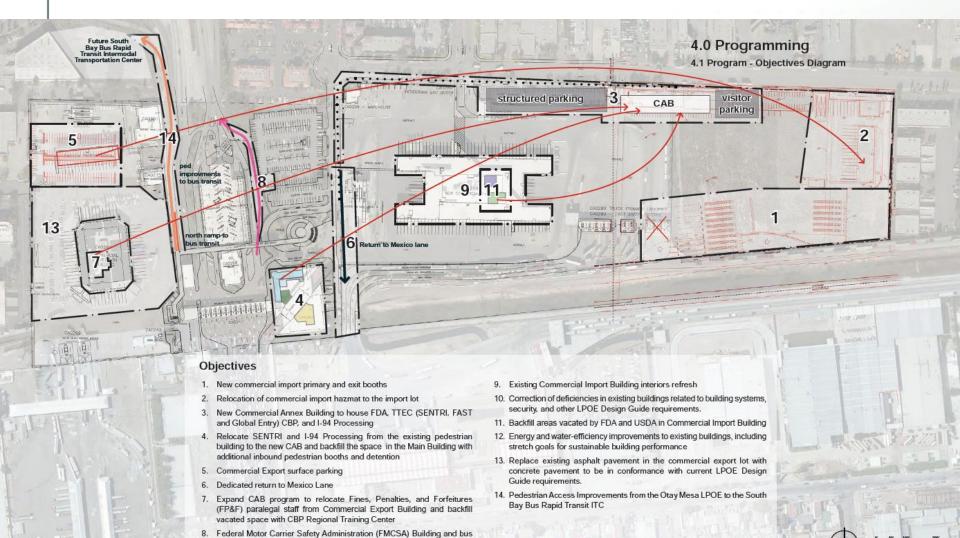
Otay Mesa LPOE

U.S. General Services Administration

July 9, 2018 Tijuana, Mexico

GSA Project Scope Diagram

inspection lanes and canopy.



*Areas shown in red taken from 2010 Modernization Plan

Planned Otay Mesa Schedule GSA **Funding Authorization** Q3/4 FY2018 **Design-Build Solicitation Award Design-Build** FY2019 Q_2 **Construction completion** Q2 FY2022

GSA



Ramón D. Riesgo U.S. General Services Administration 333 West Broadway, Suite 1001 San Diego, CA 92101-8843 Tel.: 619.557.5092 Fax: 619.557.7335 ramon.riesgo@gsa.gov

www.gsa.gov